

Leon County Department of Development Support and Environmental Management

Street Naming Notification Information for Leon County And The City of Tallahassee, FL.

October 2022 through January 2023





Leon County Department of Development Support and Environmental Management



DATE: January 19, 2023

TO: Distribution List

FROM: Lisa Scott, Leon County Addressing Program Coordinator

<u>SUBJECT:</u> Street Name Communications for Leon County and the City of

Tallahassee Florida from October 2022 through January 2023

The Department of Development Support and Environmental Management has approved this information packet for both Leon County and the City of Tallahassee. A location map of each street is included for reference.

Leon County New Street Name Notice

Horseman's Bluff a Public Subdivision – Located in Township and Section, 22-25, 1S and 2W.

- 1. Weymouth Rd. address range is: 7260 7280.
- 2. Martingale Ln. address range is: 100 375.
- 3. Kimblewick Way address range is: 7300 7375.
- 4. Hackamore Pl. address range is: 220 320.
- 5. Pelham Ct. address range is: 7200 7250.

Cawthon Multi Family Development - Located in Township and Section 14-08, 1N and 2E Bannerman Dr. – a public street with an address range of 7800 -7999.

Leon County Street Name Amended Notification

Bannerman Commons Phase II a Public Subdivision – Located in Township and Section 14-22, 2N and 1E. The street name of **'Harahan Street'** has been changed to **'Gatsby Run'** with a revised address range of 6600 – 6630. Note: this rename was approved prior to the official recording for phase. Please update your tracking systems effective immediately. All previously approved street names within this subdivision remain unchanged.



The City of Tallahassee New Street Name Notifications

For additional information contact the City of Tallahassee Growth Management Department at (850) 891-7100 or by email at <u>Addressing@talgov.com</u>

Claret Village a public subdivision - In Township and Section 31-01, 1S and 1E. The following streets are approved for this location:

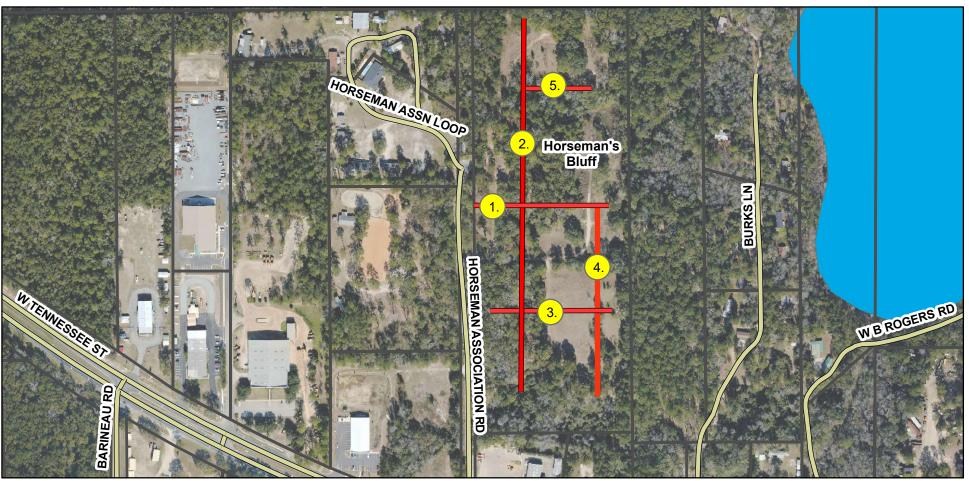
- 1. Alexander St.
- 2. Wooster Dr.
- 3. Rochambeau Dr.
- 4. Hercules Ln.
- 5. Benedict Ln.
- 6. Barton Ln.
- 7. Adrienne Dr.
- 8. Tallmadge Ln


The previous street name of TROUT TRL for this location has been rescinded effective immediately.



New Street Name Notification Map for Leon County FL.

Leon County Addressing Unit Department of Development Support and Environmental Management





Legend

Horseman's Bluff Subdivision in Township and Section 22-25, 1S and 1W

- 1. Weymouth Rd. address range is: 7260 7280.
- 2. Martingale Ln. address range is: 100 375.
- 3. Kimblewick Way address range is: 7300 7375.
- 4. Hackamore Pl. address range is: 220 320.
- 5. Pelham Ct. address range is: 7200 7250.





New Street Name Notification Map for Leon County FL.


Leon County Addressing Unit Department of Development Support and Environmental Management

Cawthon Multi-Family Development Located in Township and Section 14-08 2N and 1E

Bannerman Dr.

A public street with an address range of 7800-7999

For street sign information contact the LC/PW Department at (850) 606-1400.

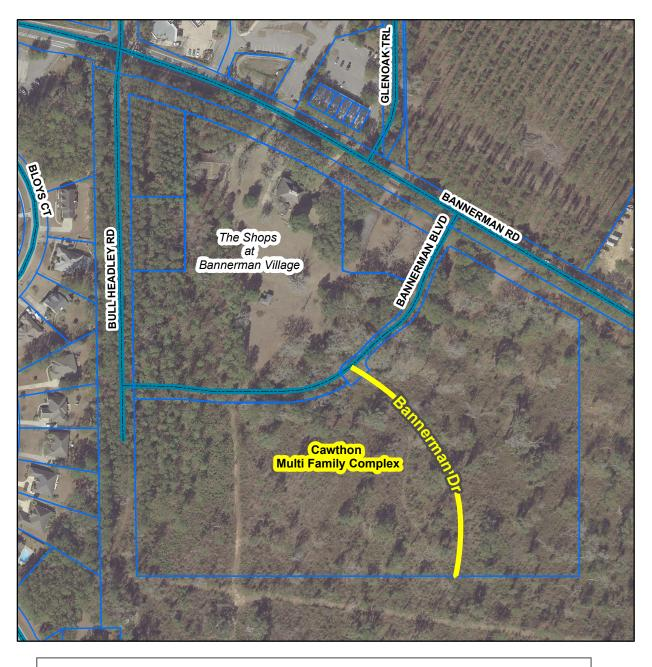


Legend

Parcels

■Roads **Image RGB**

■Red: Red Green: Green ■Blue: Blue



TE: This product has been compiled from the most accurate source data from Leon County, the City of Tallahassee, and the Leon County Property Appraiser's Office. However, this product is for reference purposes only and is not to be construed as a legal document or survey instrument. Any reliance on the information contained herein is at the user's own risk. Leon County, the City of Tallahassee, and the Leon County Property Appraiser's Office assume no responsibility for any use of the information contained herein or any loss resulting therefrom.







Street Name Change Notification Map for Leon County FL.

Addressing Unit
Leon County
Department of Development Support
and Environmental Management

Bannerman Common Subdivision
Phase II
Harahan Street
has been renamed to
'GATSBY RUN'
The address range is 6600-6630

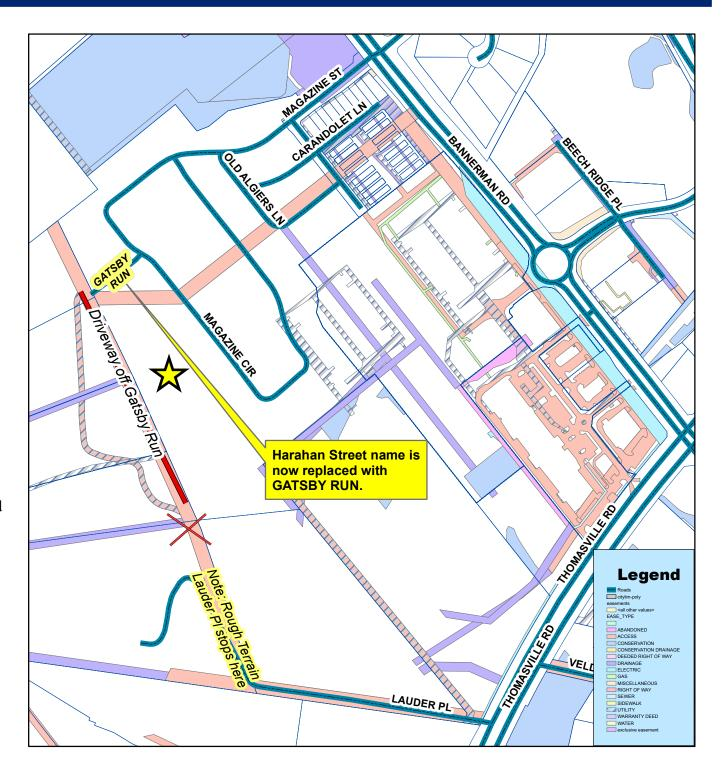
Special Note:

The street is public/paved and built to Leon County specifications. The driveway connection and recorded easement identified in this map is also a paved connection to Gatsby Run. Please update your tracking system to reflect this street name change.

All previously approved street names within this phase are true and correct and remains unchanged.









New Street Name Notification Map for Leon County and The City of Tallahassee

Addressing Unit
Leon County
Department of Development Support
and
Environmental Management

Claret Village a Public Subdivision In Township and Section 31-01, 1S and 1E

1. Alexander St.

5. Benedict Ln.

2. Wooster Dr.

6. Barton Ln.


3. Rochambeau Dr.

7. Adrienne Dr.

4. Hercules Ln.

8. Tallmadge Ln

The previous street name of TROUT TRL for this location has been rescinded effective immediately.







TE: This product has been compiled from the most accurate source data from Leon County, the City of Talbahasses, and the Leon County Property Appraiser's Office. However, this product is for reference purposes only and in not be to constitute as a legal document of survey relations on the histomation contained herein is at the user's own risk, acon County, the City of Talbahassee, and the Leon County Property Appräser's Office assume no responsibility for any use of the information contained herein

